

#### India Meteorological Department (Ministry of Earth Sciences)

#### BULLETIN NO. 14 (BOB/07/2022)

TIME OF ISSUE: 1400 HOURS IST

DATED: 24.10.2022

FROM: INDIA METEOROLOGICAL DEPARTMENT (FAX NO. 24643965/24699216/24623220)

TO: CONTROL ROOM, NDM, MINISTRY OF HOME AFFAIRS (FAX.NO. 23093750) CONTROL ROOM NDMA (FAX.NO. 26701729) CABINET SECRETARIAT (FAX.NO.23012284, 23018638) PS TO HON'BLE MINISTER FOR S & T AND EARTH SCIENCES (FAX NO.23316745) SECRETARY, MOES (FAX NO. 24629777) H.Q. (INTEGRATED DEFENCE STAFF AND CDS) (FAX NO. 23005137/23005147) **DIRECTOR GENERAL, DOORDARSHAN (23385843)** DIRECTOR GENERAL, AIR (23421105, 23421219) PIB MOES (FAX NO. 23389042) UNI (FAX NO. 23355841) D.G. NATIONAL DISASTER RESPONSE FORCE (NDRF) (FAX NO. 26105912, 2436 3260) DIRECTOR, PUNCTUALITY, INDIAN RAILWAYS (FAX NO. 23388503) CHIEF SECRETARY, GOVT. WEST BENGAL (FAX NO. 033-22144328) CHIEF SECRETARY, GOVT. OF ODISHA (FAX NO. 0674 -2536660) CHIEF SECRETARY, GOVT. OF ASSAM (FAX NO. 0361-2237200) CHIEF SECRETARY, GOVT. OF MEGHALAYA (FAX NO. 0364-2225978) CHIEF SECRETARY, GOVT. OF NAGALAND (FAX NO. 0370-2270057) CHIEF SECRETARY, GOVT. OF MIZORAM (FAX NO. 0389 2322745) CHIEF SECRETARY, GOVT. OF MANIPUR (FAX NO. NA) CHIEF SECRETARY, GOVT. OF TRIPURA (FAX NO. 0381-2414013/ 2351122) CHIED SECRETARY, GOVT. OF ARUNACHAL PRADESH (FAX NO. 0360-2212466, 2215719) CHIEF SECRETARY, GOVT. OF ANDHRA PRADESH (FAX NO. 0863-2441029, 08645-246600)

# Subject: Cyclonic Storm "SITRANG" (pronounced as "Si-Trang") over Northwest and adjoining central Bay of Bengal (Cyclone Warning for West Bengal coast: Orange Message)

The cyclonic storm "**SITRANG**" **pronounced as "Si-Trang**" over northwest and adjoining central Bay of Bengal moved north-northeastwards with a speed of 31 kmph during past 06 hours and lay centered at 1130 hours IST of today, the 24<sup>th</sup> October over the same region near latitude 19.3<sup>o</sup>N and longitude 89.5<sup>o</sup>E, about 300 km south southeast of Sagar Island and 390 km south-southwest of Barisal (Bangladesh).

It is very likely to continue to move north-northeastwards and intensify further into a severe cyclonic storm during next 06 hours. Continuing to move north-northeastwards thereafter, it is very likely to cross Bangladesh coast between Tinkona Island and Sandwip close to Barisal around 25th October early hours.

Date/Time(IST)	Position (Lat. <sup>⁰</sup> N/ long. <sup>⁰</sup> E)	Maximum sustained surface wind speed (Kmph)	Category of cyclonic disturbance
24.10.22/1130	19.3/89.5	80-90 gusting to 100	Cyclonic Storm
24.10.22/1730	20.5/90.0	90-100 gusting to 110	Severe Cyclonic Storm
24.10.22/2330	21.7/90.4	90-100 gusting to 110	Severe Cyclonic Storm
25.10.22/0530	23.0/90.9	75-85 gusting to 95	Cyclonic Storm
25.10.22/1130	24.3/91.5	45-55 gusting to 65	Depression
25.10.22/2330	26.9/92.4	25-35 gusting to 45	Low Pressure Area

#### Forecast track and intensity are given below:

#### Realized Rainfall:

Light to moderate rainfall has occurred at many places over coastal districts of north Odisha and West Bengal during past 24 hours ending at 0830 hours IST of today, the 24<sup>th</sup> October 2022.

#### Warnings:

#### (i) Rainfall (warning graphics enclosed)

**Odisha:** Light to moderate rainfall at many places is likely over north coastal Odisha on 24<sup>th</sup> with possibility of isolated heavy rainfall over Vadrak and Balasore districts.

**West Bengal:** Light to moderate rainfall at most places with isolated **heavy to very heavy rainfall** is likely over coastal districts of West Bengal (South & North Parganas, East Medinipur & adjoining areas of West Medinipur) on 24<sup>th</sup> October. Light to moderate rainfall at many with isolated **heavy to very heavy rainfall** is likely over coastal districts (South & North Parganas and Nadia) of West Bengal on 25<sup>th</sup> October.

#### Northeastern States:

Light to moderate rainfall at most places with **heavy to very heavy rainfall** at isolated places is likely over North Assam, Arunachal Pradesh, Nagaland & Manipur; **heavy to Extremely heavy rainfall** likely over South Assam, Meghalaya, Mizoram, & Tripura on 24<sup>th</sup> October.

Light to moderate rainfall at most places with isolated **heavy to very heavy rainfall** is likely over Arunachal Pradesh, Assam, Meghalaya, Mizoram, & Tripura on 25<sup>th</sup> and isolated **heavy rainfall** is likely over Arunachal Pradesh, northeast Assam and Nagaland on 26<sup>th</sup> October.

#### (ii) Wind warning:

**24<sup>th</sup> October:** Gale wind speed reaching 80-90 kmph gusting to 100 kmph prevailing over westcentral & adjoining eastcentral Bay of Bengal and north Bay of Bengal. It would further increase gradually becoming 90-100 kmph gusting to 110 kmph over the same region from today, the 24<sup>th</sup> evening till 25<sup>th</sup> morning.

Squally wind speed reaching 50-60 kmph gusting to 70 kmph is prevailing along & off West Bengal coast and 40-50 kmph gusting to 50 kmph along & off Odisha coast. It would gradually increase becoming 60-80 kmph gusting to 90 kmph along and off West Bengal coast and 50-60 kmph gusting to 70 kmph along and off north Odisha coast from the evening hours of today.

Squally wind speed reaching 40-50 kmph gusting to 60 kmph is likely over Mizoram & Tripura from tonight.

**25<sup>th</sup> October:** Gale wind speed reaching 90-100 kmph gusting to 110 kmph is likely over north Bay of Bengal and along & off Bangladesh coast till early morning and gradually decrease becoming 50-60 gusting 70 kmph by noon.

Gale wind speed reaching 70-90 kmph gusting to 100 kmph likely along & off 24 Parganas District and 60-70 kmph gusting to 80 kmph along & off east Medinipur district off West Bengal coast till early morning. It would gradually decrease becoming 45-55 kmph gusting to 65 kmph along & off above areas by noon.

Squally wind speed reaching 40-50 gusting to 60 kmph is likely along and off Balasore district & 35-45 kmph gusting to 55 kmph along & off remaining north coastal districts of Odisha in the morning.

Squally wind speed reaching 50-60 kmph gusting to 70 kmph is likely over Tripura and 45-55 kmph gusting to 65 kmph is likely over Mizoram, south Assam and adjoining east Meghalaya & Manipur till evening and decrease thereafter gradually.

#### (iii) Sea condition

**24<sup>th</sup> October: High** Sea conditions are prevailing over westcentral & adjoining eastcentral Bay of Bengal and north Bay of Bengal; **Rough to very rough** Sea conditions are prevailing along & off Odisha-West Bengal-Bangladesh coasts. It would become **high to very high** from 24<sup>th</sup> evening along & off West Bengal-Bangladesh coasts.

**25<sup>th</sup> October: Very high** to **high** over north Bay of Bengal along & off Bangladesh-West Bengal coasts in the morning and improve gradually from noon.

#### (iv) Storm Surge Warning (warning graphics enclosed)

(I) Tidal wave of about 2.0 m height above astronomical tide is likely to inundate low lying areas of Bangladesh coast near the landfall area around the time of landfall.

(ii) Tidal wave of about 1.0 m height above astronomical tide is likely to inundate low lying areas of West Bengal (North & South 24 Parganas) around the time of landfall.

#### (v) Fishermen Warning (warning graphics enclosed)

Fishermen are advised not to venture into central Bay of Bengal on 24th, north & adjoining central Bay of Bengal on 24th and 25th October, 2022.

Fishermen are advised not to venture into Sea along and off Odisha, West Bengal & Bangladesh coasts during 24th to 25th October. Fishermen out at sea are advised to return to the coast.

## (vi) Damage expected over coastal districts of West Bengal (South and North 24 Parganas and East Mednipur)

- Damage to thatched huts.
- > Damage to power and communication lines due to breaking of branches.
- > Major damage to Kutcha and minor damage to Pucca roads.
- > Damage to paddy crops, banana, papaya trees and orchards.
- > Sea water inundation in low lying areas after erosion of Kutcha embankments

#### (vii) Damage expected over Tripura, Mizoram, Meghalaya, Manipur and South Assam

- Damage to standing crops including agricultural and horticultural crops due to heavy rain and squally winds
- Breaking of tree branches and uprooting of small tress like drumsticks, banana and papaya trees
- Inundation/localized flooding in low lying areas due to heavy rains
- > Localised landslides/ mudslides/ mud slips/ mud sink possibility due to heavy rain

- > Traffic may be disrupted due to poor visibility in association with heavy rain
- > Vulnerable structures like hoardings, tents and display boards may be damaged

#### (viii) Action suggested for West Bengal

- > Total suspension of fishing operations.
- > People to remain in safe places.

#### (ix) Action suggested for Tripura, Mizoram, Meghalaya, Manipur and South Assam

- > People are advised to be cautious while going outside
- Regulate traffic
- > People should not move nearby to vulnerable structures

#### (viii) Advisory for On-shore and Off-shore Installations

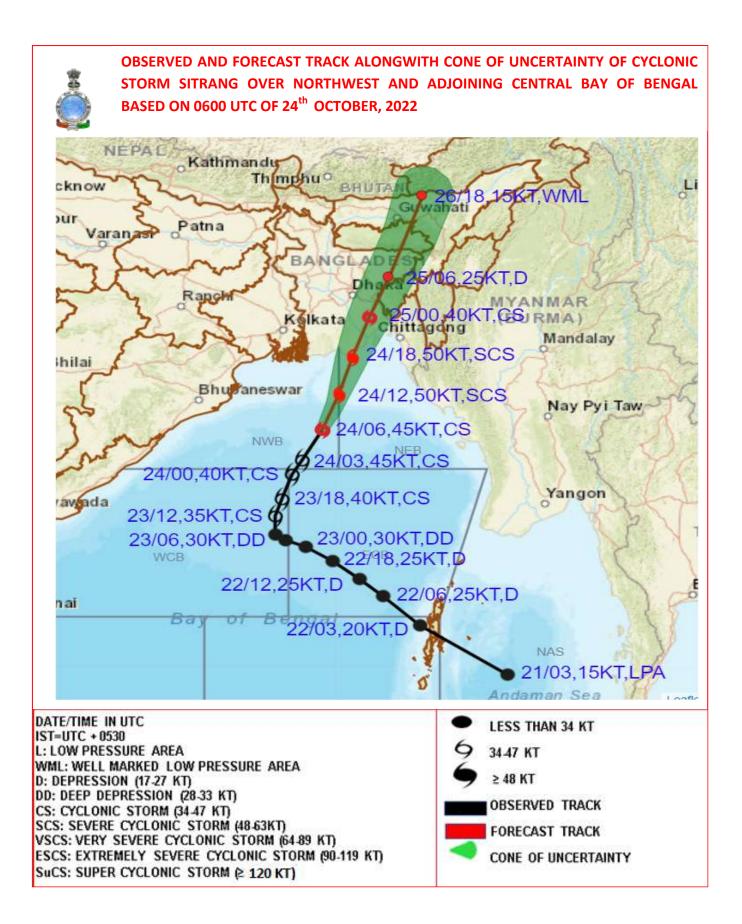
Regulation of off-shore activities from 24th over central and North Bay of Bengal till 25th. Suspension of off-shore activities during 24<sup>th</sup> to 25<sup>th</sup> October along and off Odisha and West Bengal coasts.

The system is under continuous surveillance and the next message will be issued at 1730 hours IST of today, the 24<sup>th</sup> October, 2022.

(AK DAS) Scientist- E, Cyclone Warning Division, New Delhi

Copy to: ACWC Kolkata/ ACWC Chennai/ CWC Bhubaneswar/CWCVisakhapatnam/MO Port Blair

*LEGEND*: Heavy Rainfall: 64.5 to 115.5mm, Very Heavy Rainfall: 115.6 to 204.4mm Most Places: more than 76% of total stations, Isolated Places: Less than 25% of total



OBSERVED AND FORECAST TRACK ALONGWITH QUADRANT WIND DISTRIBUTION OF CYCLONIC STORM SITRANG OVER NORTHWEST AND ADJOINING CENTRAL BAY OF BENGAL BASED ON 0600 UTC OF 24<sup>th</sup> OCTOBER, 2022




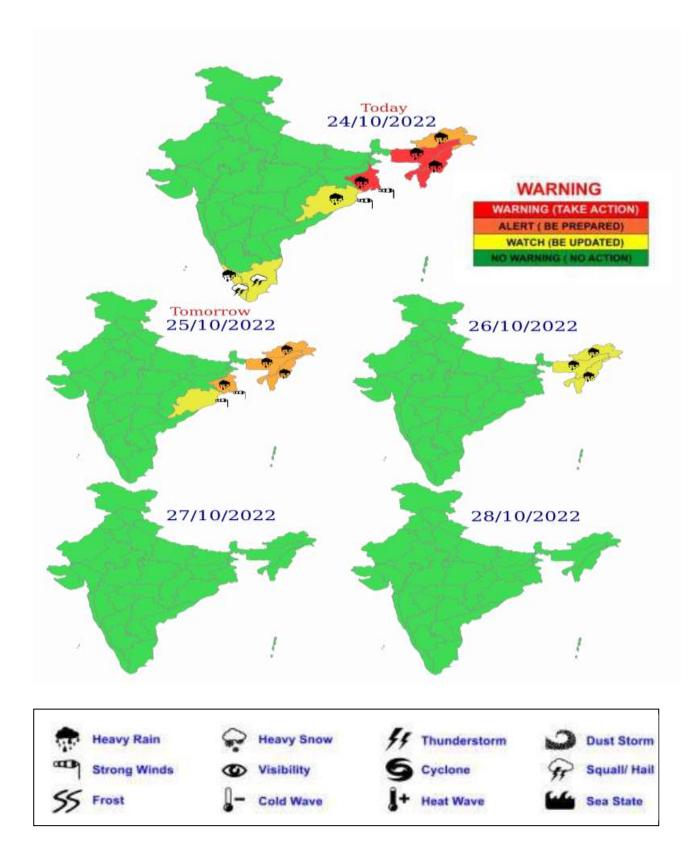
SuCS: SUPER CYCLONIC STORM (≥20 KT)	<u> </u>
IMPACT OVER T	HE SEA

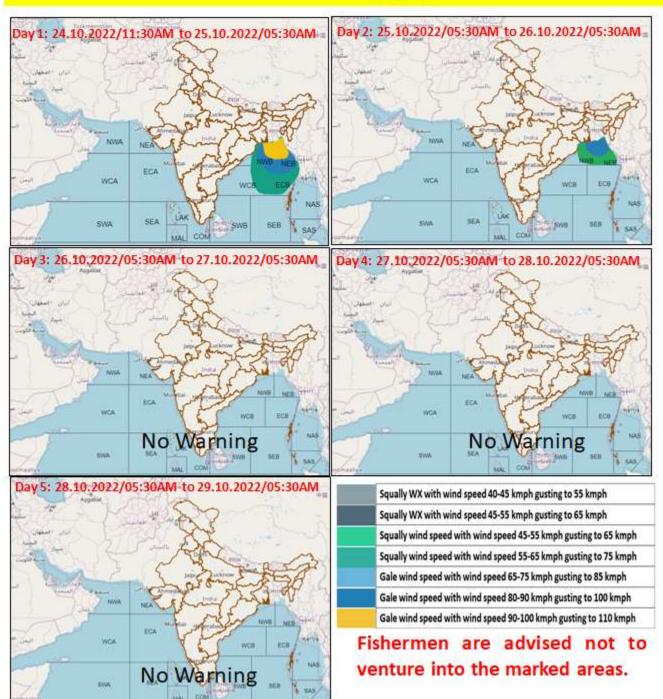
MSW (knot/kmph)	Impact	Action
28-33 (52-61)	Very rough seas	Total suspension of fishing operations
34-49 (62-91)	High to very high seas	Total suspension of fishing operations
50-63 (92-117)	Very high seas	Total suspension of fishing operations
≥ 64 (≥118)	Phenomenal	Total suspension of fishing operations

64 KT (≥118 KMPH)

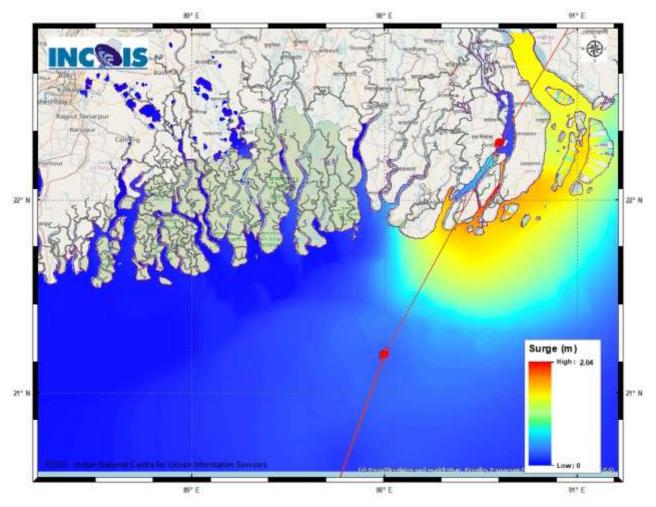








### **Fishermen warning graphics**



Storm Surge Warning Graphics